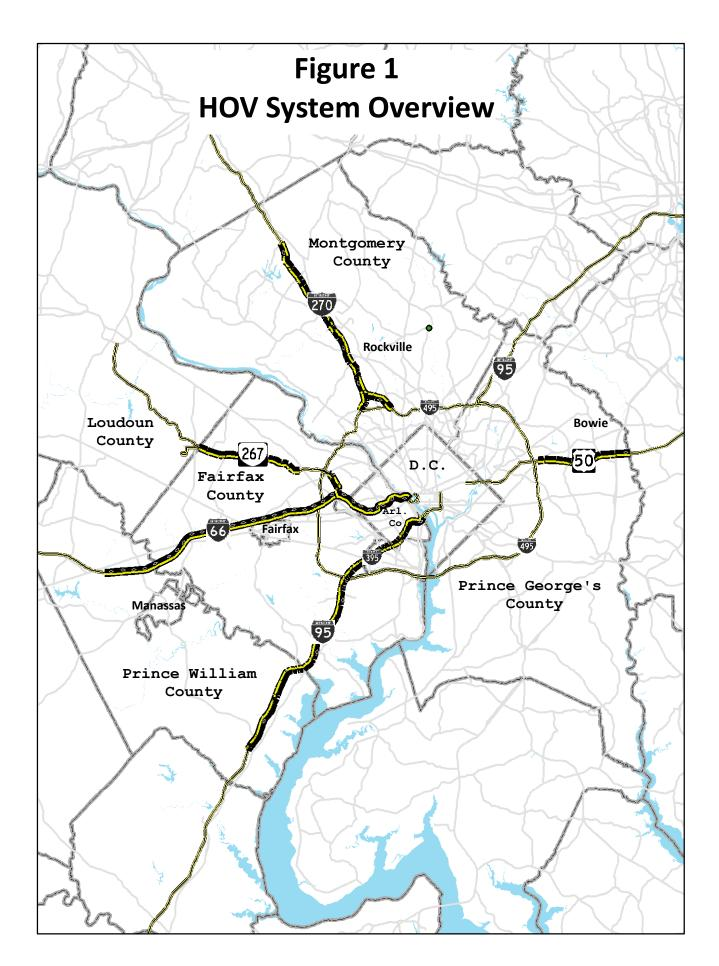
2014 PERFORMANCE OF HIGH-OCCUPANCY VEHICLE FACILITIES ON FREEWAYS IN THE WASHINGTON REGION

TPB Technical Committee Friday, June 5, 2015

C. Patrick Zilliacus



What was measured

- Vehicle occupancies and traffic in HOV and non-HOV lanes
- Travel times, using GPS units and a revised processing methodology

Corridors

- I-95/I-395 (before conversion to 95 Express Lanes)
- I-66
- Va. 267
- I-270
- U.S. 50
- Did not include 495 Express Lanes or Md. 200 (ICC)

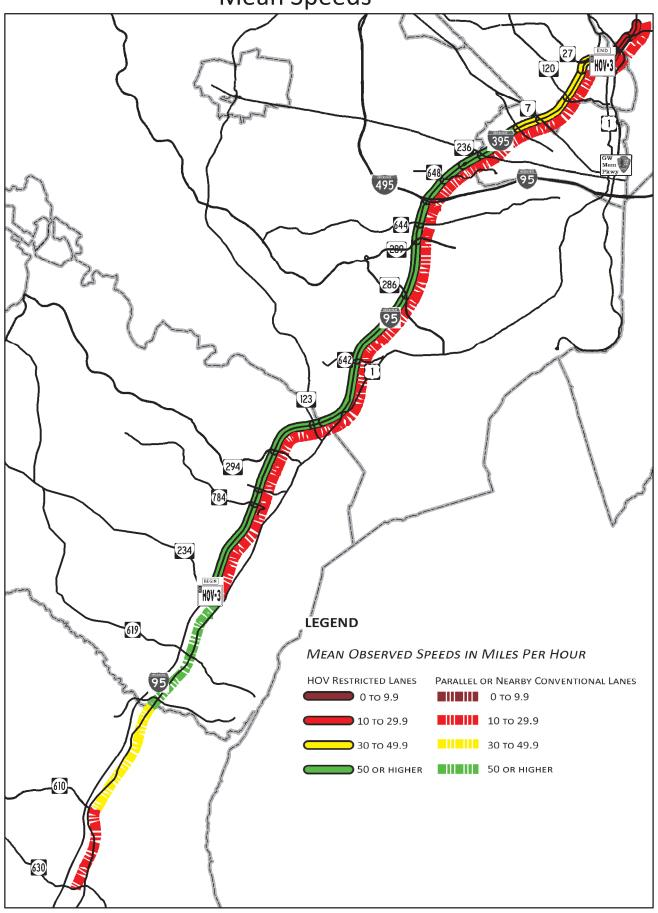
When

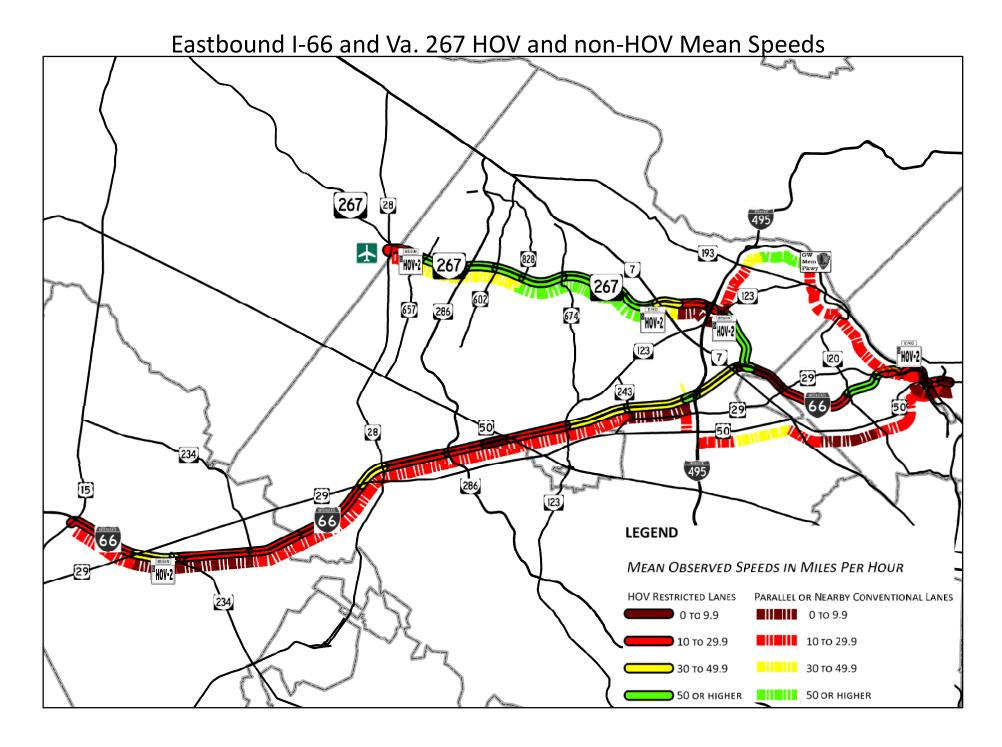
- A.M. Only
- Inbound movements except on U.S. 50,
 John Hanson Highway (both directions HOV restrictions there are 24/7)
- Data Collected Spring 2014 and Fall 2014

Speeds

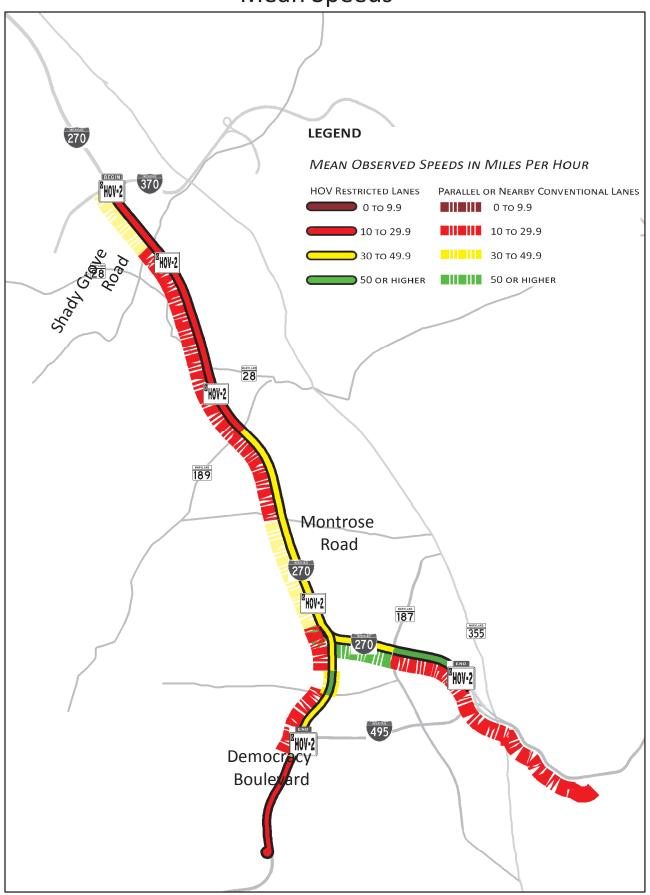
- Travel time runs were done in each HOV corridor - HOV and non-HOV trips
- The barrier-separated HOV lanes along I-95/I-395 performed well
- The inside-the-Beltway HOV lanes on I-66 were congested in places
- Concurrent-flow HOV lanes along I-66 (outside Beltway) and along I-270 did not perform especially well.

I-95 and I-395 Northbound HOV and Non-HOV Mean Speeds

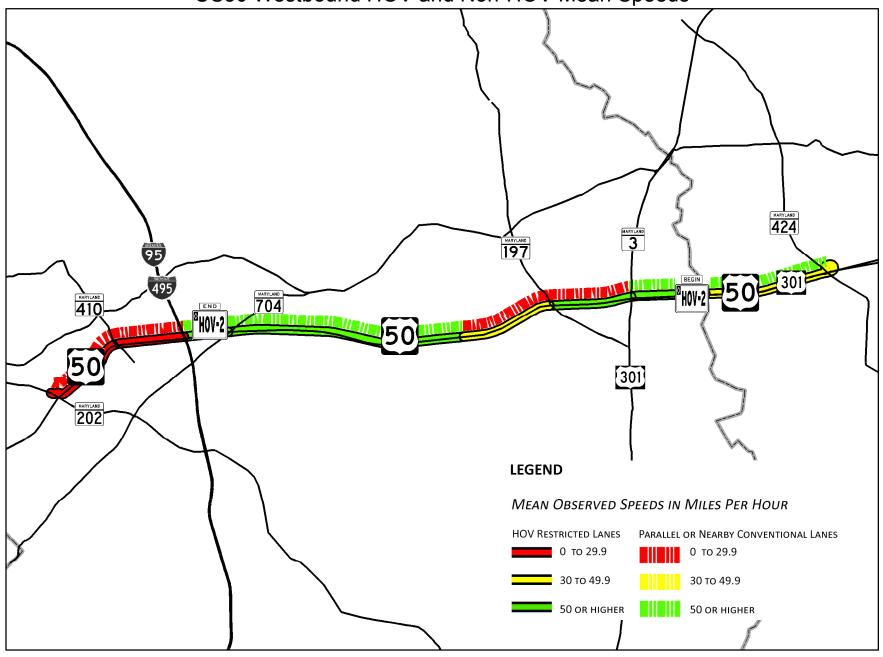


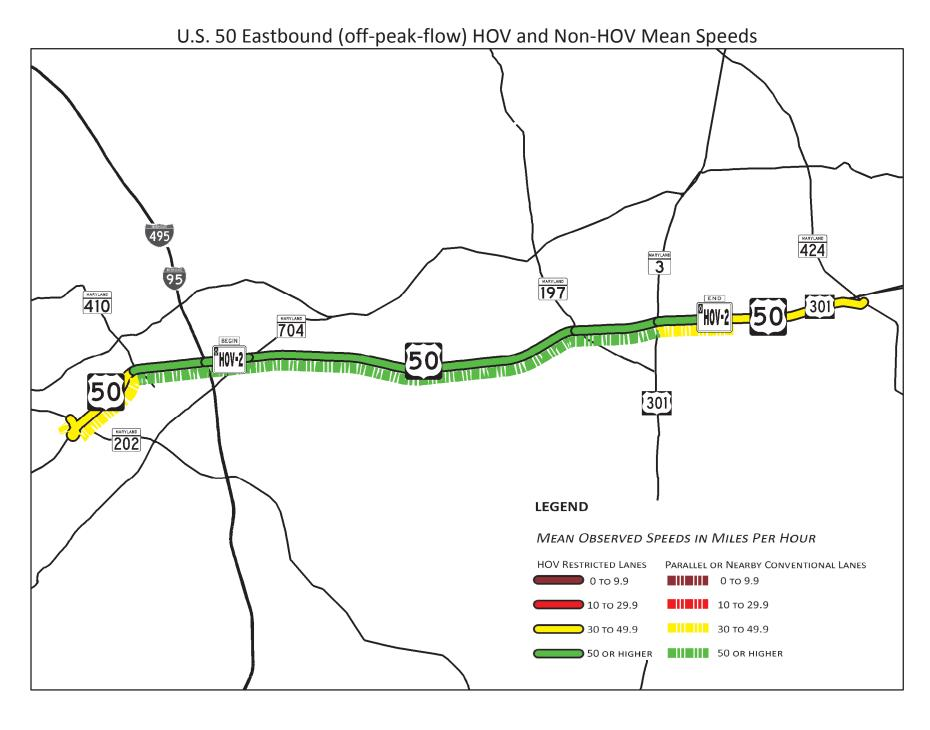


I-270 Soutbound HOV and non-HOV runs Mean Speeds



US50 Westbound HOV and Non-HOV Mean Speeds





Counts

- Average auto occupancy in HOV lanes is nearly always less than the HOV requirement
- In Virginia, hybrids are part of the reason for this - and on I-66, the "Dulles" exemption

Table 3 Observed average auto occupancies in the A.M. peak direction during HOV-restricted periods (Spring, 2014)									
Facility	HOV lane average auto occupancies	Number of autos needed to move 1000 persons at HOV occupancy rate	Non-HOV lane	Number of autos needed to move 1000 persons at non- HOV occupancy - rate					
I-395 Shirley Highway between Va. 120 (S. Glebe Road) and Arlington Ridge Road	2. 8	360	1. 1	910					
I-95 Shirley Highway between Va. 7100 (Fairfax County Parkway) and Va. 7900 (Franconia Springfield Parkwav)	2. 6	380	1. 1	910					
I-66 between Sycamore Street and Fairfax Drive	1. 7	590	N/ A	N/ A					
I-66 between Va. 243 (Nutley Street) and I-495	1. 9	530	1. 1	910					
I-270 between the "split" and Rockledge Drive	1. 9	530	1. 0	1000					
I-270Y (I-270 Spur) between the "split" and Democracy Boulevard	1. 8	560	1. 0	1000					
Va. 267 (Dulles Toll Road) west of Va. 7 (Leesburg Pike)	1. 9	530	1. 1	910					
U.S 50 between Md. 197 (Collington Road) and Md. 704 (MLK, Jr. Highway)	1. 6	630	1. 0	1000					

Note:

⁻ Average auto occupancy rounded to nearest 1/10.

Table 4 2014 Observed average HOV auto occupancies in the A.M. Peak Direction Over Time Year **Facility** 1997 1998 1999 2004 2007 2010 2014 I-395 Shirley Highway between Va. 120 (S. Glebe 2.7 2.6 2.9 2.5 2.5 2.8 2.8 Road) and Arlington Ridge Road I-95 Shirley Highway between Va. 286 (Fairfax County 2.8 2.6 2.6 2.5 2.6 2.6 2.8 Parkway) and Va. 289 (Franconia Springfield Parkwav) I-66 between Sycamore 1.8 1.7 1.7 1.8 1.8 1.8 1.5 Street and Fairfax Drive I-66 between Va. 243 (Nutlev 2.0 1.7 1.9 2.0 1.9 1.8 1.9 Street) and I-495 I-270 between the "split" 1.9 1.7 1.7 1.9 1.5 2. 0 1.9 and Rockledge Drive I-270Y (I-270 Spur) between 1.9 1.8 1.8 1.5 1.8 1.9 1.8 the "split" and Democracy **Boulevard** I-270 between Montrose N/ A N/A N/A 1.7 1.6 1.9 1.9 Road and the "split" Va. 267 (Dulles Toll Road) NAN/A 1.8 1.8 1.8 1.7 1.6 west of Va. 7 (Leesburg Pike) U.S 50 between Md. 197 NA1.9 N/A N/ A 1.9 1.6 1.8 (Collington Road) and Md.

Notes:

704 (MLK, Jr. Highway)

⁻ Data in table are rounded.

Table 5									
Observed person movements in the A.M. peak direction during HOV-restricted periods (Spring, 2014)									
Facility	Number of HOV	HOV lane person movements (autos, van- pools, motorcycles and	HOV lane persons per	Number of non-	Non-HOV lane person movements during	Non-HOV lane persons			
And Hours of HOV- restricted operation	lanes	buses) during HOV- restricted period	lane per hour	HOV lanes	HOV-restricted period	per lane per hour			
I-395 Shirley Hwy. between Va. 120 (S. Glebe Rd.) and Arlington Ridge Rd. 6:00 A.M. to 9:00 A.M.	2	27, 200	4, 500	4	21, 600	1, 800			
l-95 Shirley Hwy. between Va. 7100 (Fairfax County Pkwy.) and Va. 7900 (Franconia Springfield Pkwy.)	2 Includes Newington	15, 700	2, 600	4	15, 700	1, 300			
6:00 A.M. to 9:00 A.M. 1-66 between Sycamore Street and Fairfax Drive 6:30 A.M. to 9:00 A.M.	Flyover Ramp	16, 300	3, 300	O No non-HOV lanes	N/ A	N/ A			
I-66 between Va. 243 (Nutley Street) and I-495 5:30 A.M. to 9:30 A.M.	1	11, 700	2, 900	3	19, 900	1, 700			
Va. 267 (Dulles Toll Road) west of Va. 7 (Leesburg Pike) 6:30 A.M. to 9:00 A.M.	1	6, 900	2, 800	3	11, 000	1, 500			
I-270 between Montrose Road and the "split" 6:00 A.M. to 9:00 A.M.	1	10, 700	3, 600	5	24, 600	1, 600			
I-270 between the "split" and Rockledge Drive 6:00 A.M. to 9:00 A.M.	1	4, 700	1, 600	3	12, 100	1, 300			
I-270Y (I-270 Spur) between the "split" and Democracy Boulevard 6:00 A.M. to 9:00 A.M.	1 Includes Westlake Drive Ramp	5, 900	2, 000	3	12, 600	1, 400			
U.S 50 between Md. 197 (Collington Road) and Md. 704 (MLK, Jr. Highwav) 24 Hours, 7 Days/Week (5:00 A.M. to 10:00 A.M. assumed in calculations)	1	4, 400	900	3	19, 500	1, 300			

Note:

⁻ All person movements rounded to nearest 100

Wrap-up

 Thanks to Andy Burke, Mark Moran, Wenjing Pu and Rich Roisman

- Questions?
- Comments welcome
- Please submit by Tuesday, June 30, 2015
- Contact information:
- E-mail ZILL@MWCOG.ORG
- Desk: 202 962 3292
- Cell: 202 236 9107